#### AUSTRALIA GEOGRAPHY OVERVIEW

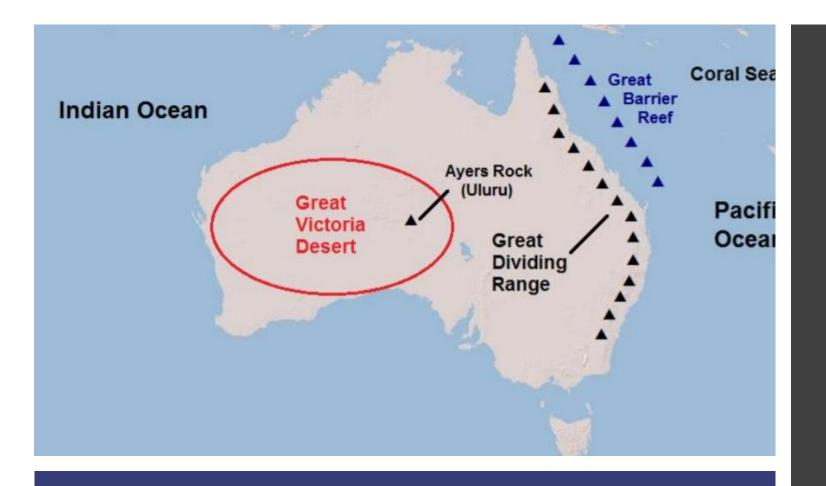
Watch the video: https://www.youtube.com/watch?v=f0PvMmTAU AQ



# CLICK THE LINK TO WATCH THE INTRODUCTORY VIDEO

Watch the video:

https://www.youtube.com/watch?v=f0PvMmTAUAQ



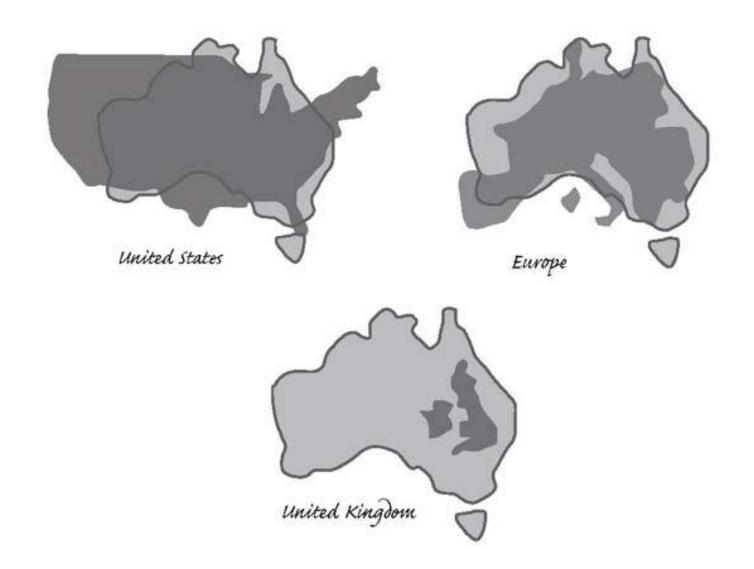
#### PHYSICAL GEOGRAPHY

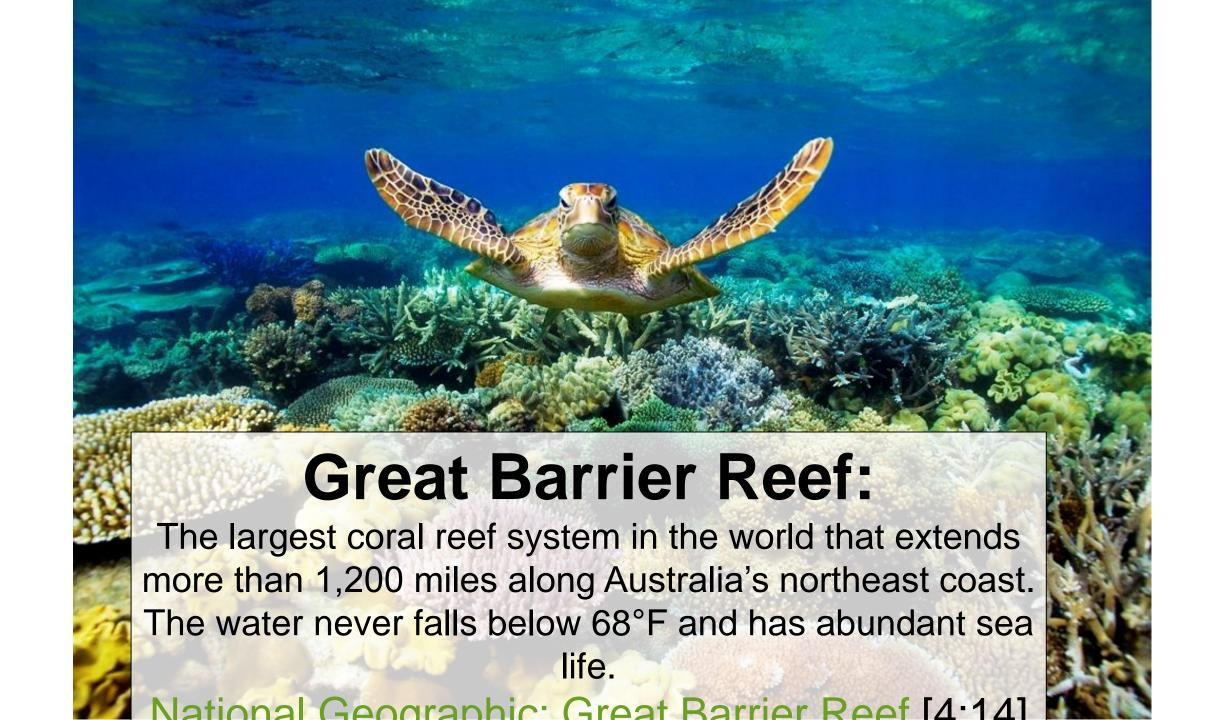
#### **Physical Features to Know**

- 1. Great Barrier Reef
- 2. Coral Sea
- 3. Pacific Ocean
- 4. Indian Ocean
- 5. Great Victoria Desert
- 6. Ayers Rock/ Mount Uluru
- 7. Great Dividing Range



# WHERE IS AUSTRALIA LOCATED?







#### Ayers Rock (Mount Uluru):

ustralia's most famous natural landmark is a red sandstone rock formation in central Australia. It is a sacred site of the Aborigines. Ayers Rock is the name that the English gave to the site, Mount Uluru is what the name used by the Aborigine People.

Uluri (Ayers Rock) [stop at 2:20]





# AUSTRALIA'S LAND & CLIMATE

Deserts cover two-thirds of the island

The interior of the island is mostly dry, flat land called the outback

The most fertile land on the island is near the coast, which has access to plenty of rain and fresh water

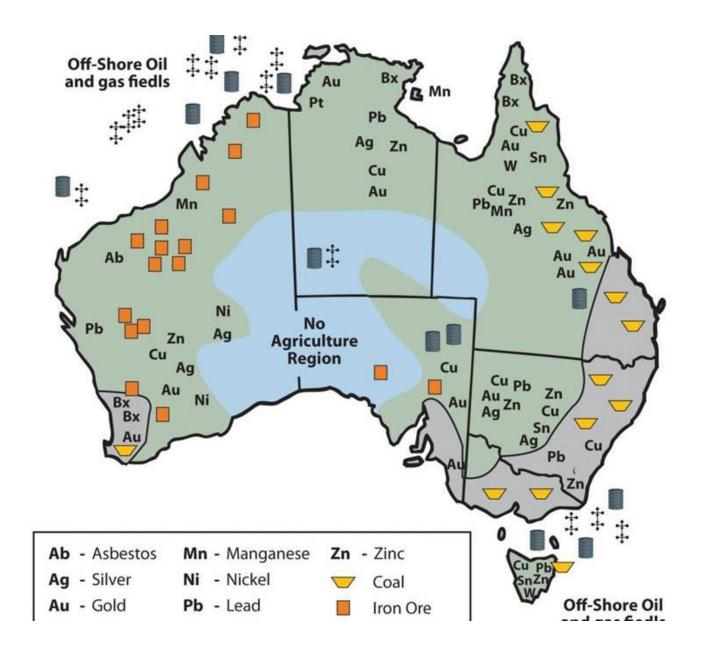
# AUSTRALIA'S LAND & CLIMATE PART 2

Summer lasts from Dec-Mar and Winter lasts from June-August

Coastal areas get plenty of rain in the summer and winter while the interior stays dry all year

On the coast temperatures are usually mild while the interior (outback) stays warm during the day and chilly at night

# AUSTRALIA'S NATURAL RESOURCES



#### **AUSTRALIA'S NATURAL RESOURCES**

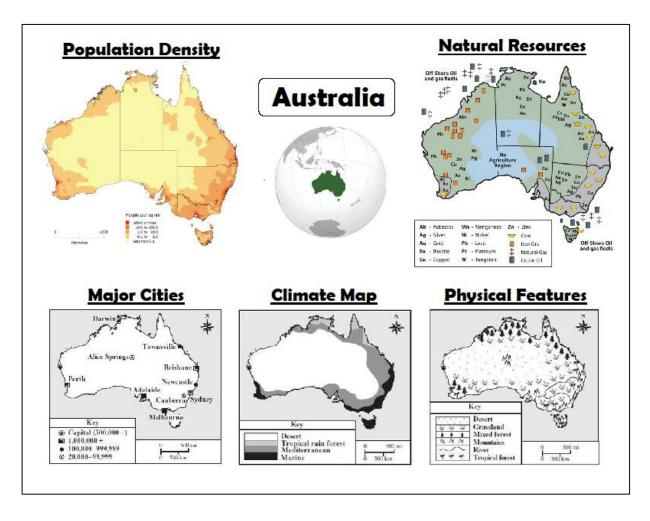
The coastline has many natural resources

One of Australia's largest natural resources is coal, which is burned for energy. Iron ore and gold are other important natural resources

It produces enough coal to provide electricity for its citizens and sells the rest to other countries

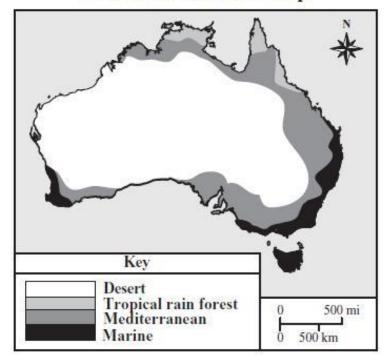
In the outback, there are huge ranches. Many farmers raise sheep that produce wool to export

#### EXAMINE THE POPULATION DENSITY, NATURAL RESOURCES, CLIMATE AND PHYSICAL FEATURES OF AUSTRALIA.

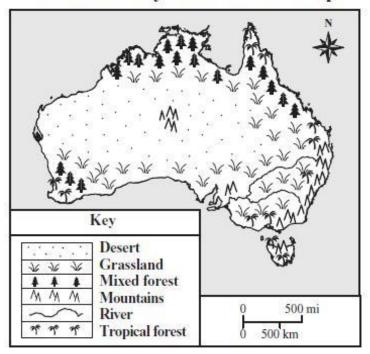


Use the maps to answer questions about Australia.

#### Australia: Climate Map

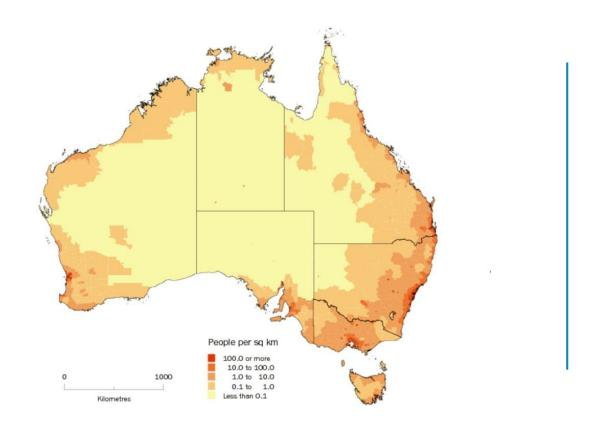


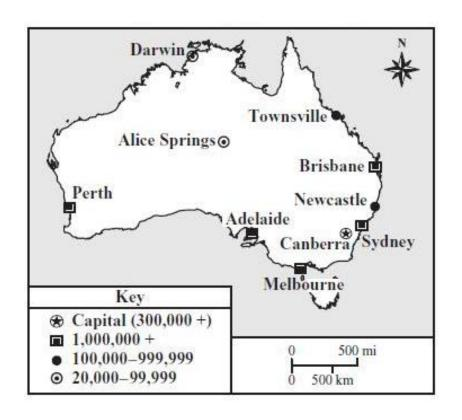
#### Australia: Physical Features Map



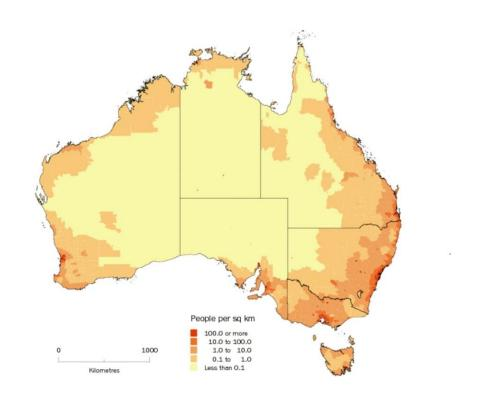
#### AUSTRALIA'S LAND & CLIMATE





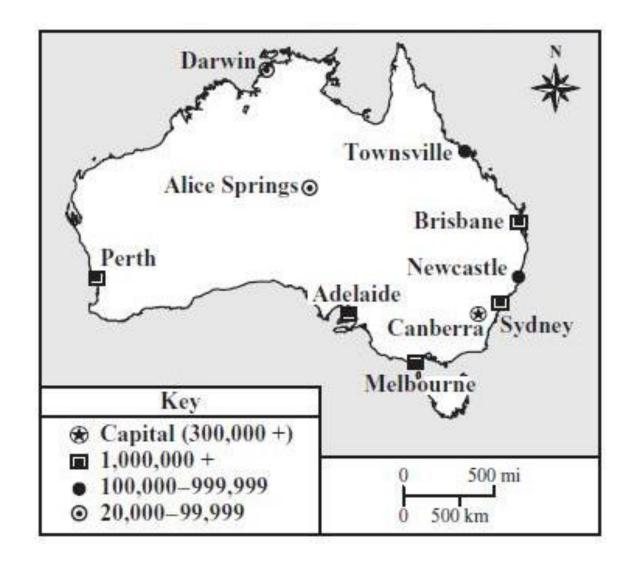


## WHERE DO MOST PEOPLE LIVE IN AUSTRALIA? WHY?



### MOST AUSTRALIANS LIVE ALONG THE EASTERN AND SOUTHEASTERN COASTLINE BECAUSE OF ITS FRESH WATER, FERTILE LAND, AND NATURAL RESOURCES.

MANY AUSTRALIANS
LIVE IN LARGE COASTAL
TOWNS WHERE THEY
HAVE ACCESS TO LARGE
INDUSTRIES AND
INTERNATIONAL
BUSINESSES.



### WHO ARE AUSTRALIA'S MAIN TRADING PARTNERS? WHY?

Export Partners: China 33.7%, Japan 18%, South Korea 7.4%, US 4.2% (2014 CIA World Factbook)

Import Partners: China 20.5%, US 10.6%, Japan 6.8%, Singapore 5%, Germany 4.7%, South Korea 4.7% (2014 World Factbook)

BECAUSE OF AUSTRALIA'S
LOCATION IN THE
SOUTHEAST PACIFIC
OCEAN, ITS MAIN TRADING
PARTNERS ARE CHINA,
JAPAN, SOUTH KOREA, AND
OTHER ASIAN COUNTRIES.



## USE THE FORM TO ANSWER THE FOLLOWING QUESTIONS...

- 1. Where do people live in Australia and why? Be sure to list the major cities they live in using the map.
- 2. Choose ONE: Great Barrier Reef, Victoria Desert, Mount Uluru. Which one are you more interested and why? Use google to research the feature you chose. Write a 3-5 summary describing the importance of that issue. Include the citation for the site you used at the end of your answer.

Form Link: <a href="https://forms.office.com/Pages/ResponsePage.aspx?id=-x3OL5-ROEmquMR">https://forms.office.com/Pages/ResponsePage.aspx?id=-x3OL5-ROEmquMR</a> D8kYLYTWZH7mFiBIgSA 9TNzy8BUMjRKR081UFJJRzZLQkY4MjNKMzJHUzVTNi4u